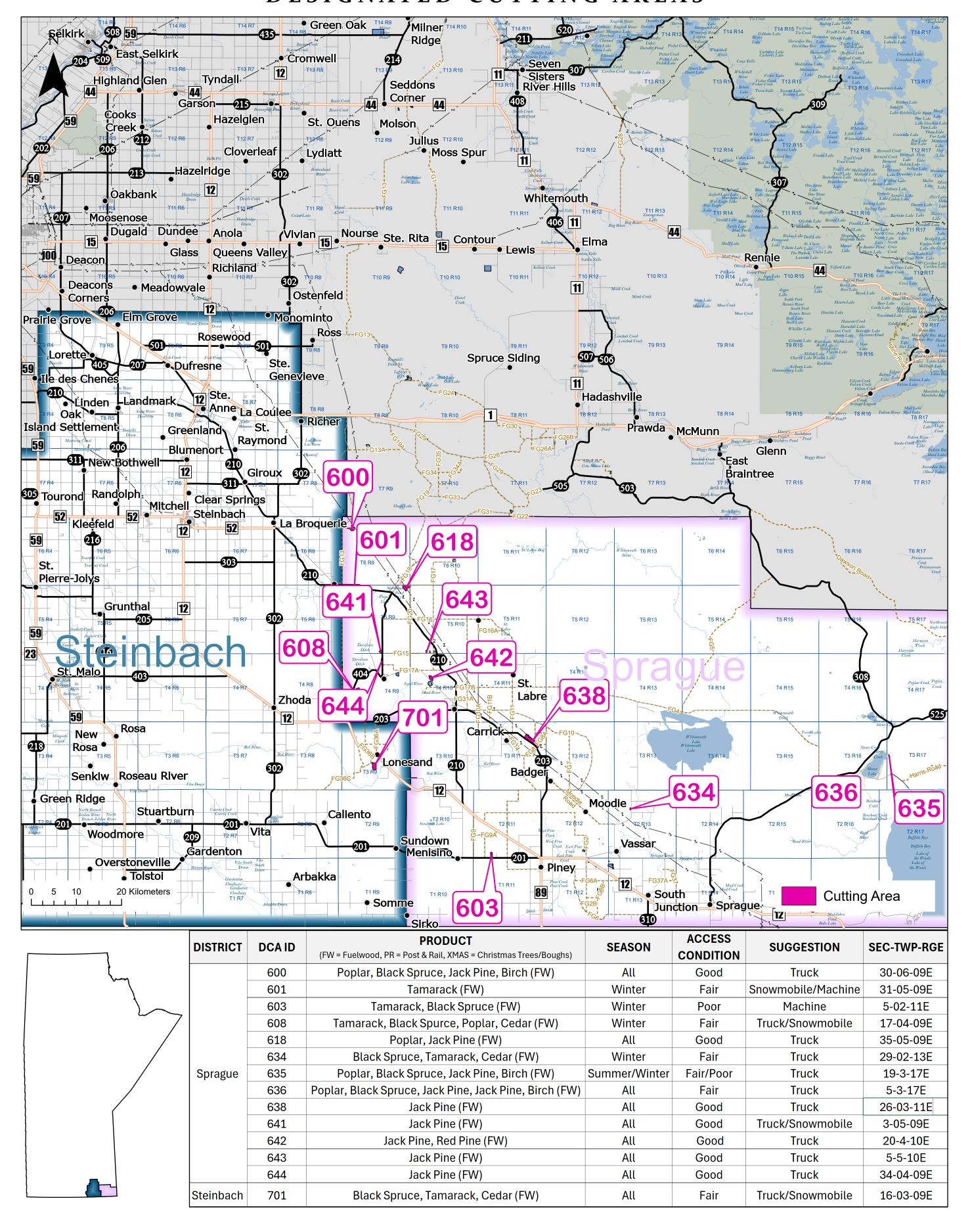
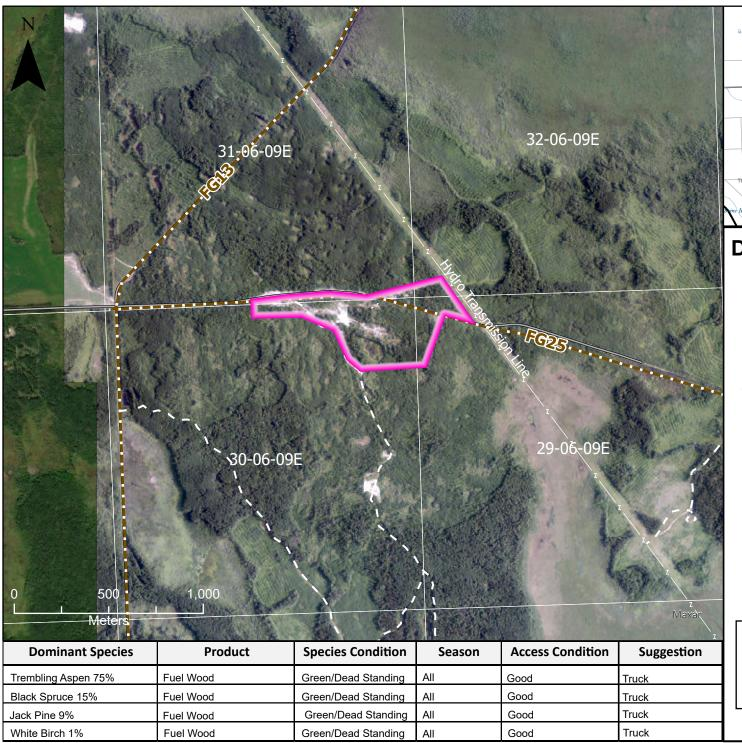
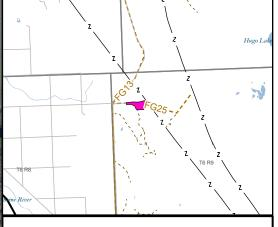
SPRAGUE & STEINBACH

DESIGNATED CUTTING AREAS







Sprague

- FMU 24 -

Sec 30 - Twp 6 - Rge 9E



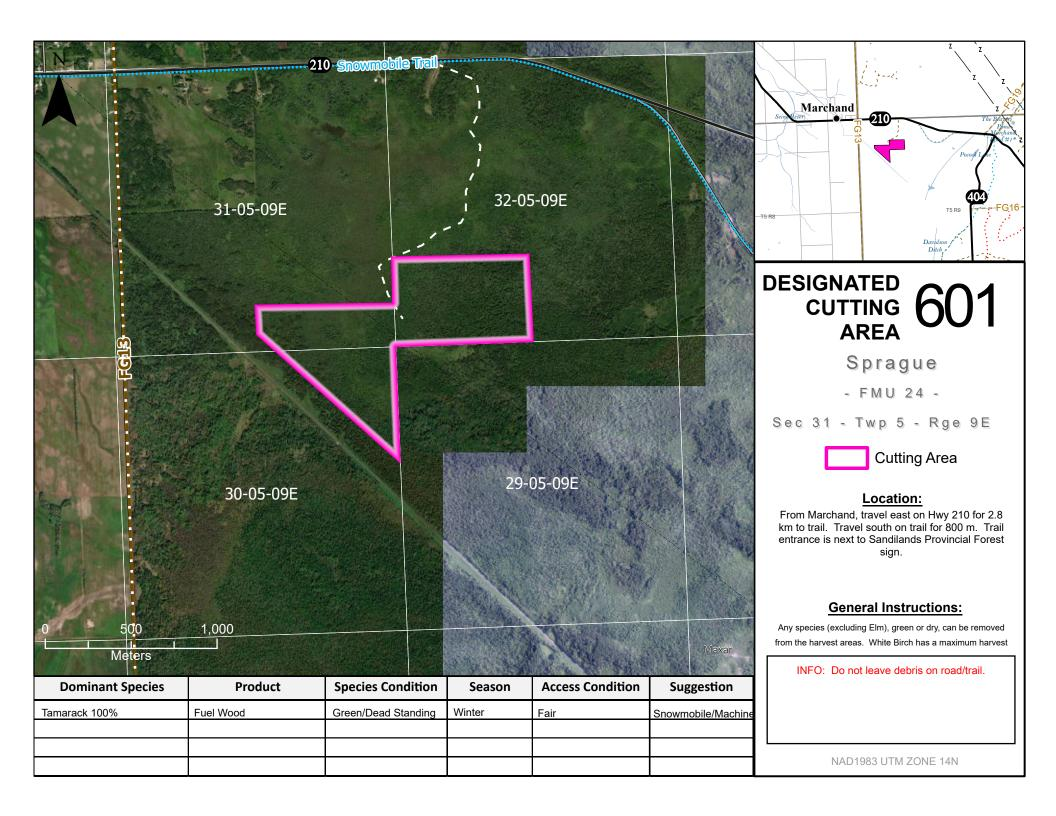
Location:

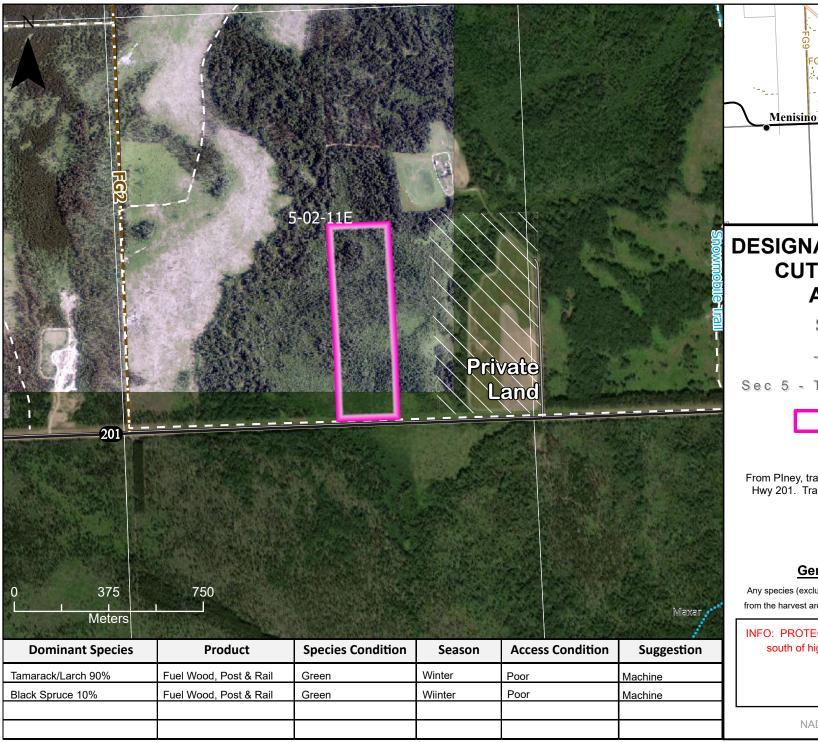
From Marchand, travel east on Hwy 210 for 2 km to Fireguard 13. Travel north on Fireguard 13 for 8.2 km to Fireguard 25. Travel east on Fireguard 25 for 700 m.

General Instructions:

Any species (excluding Elm), green or dry, can be removed from the harvest areas. White Birch has a maximum harvest

INFO: Do not leave debris on road/trail.







12

Sprague

- FMU 24 -

Sec 5 - Twp 2 - Rge 11E



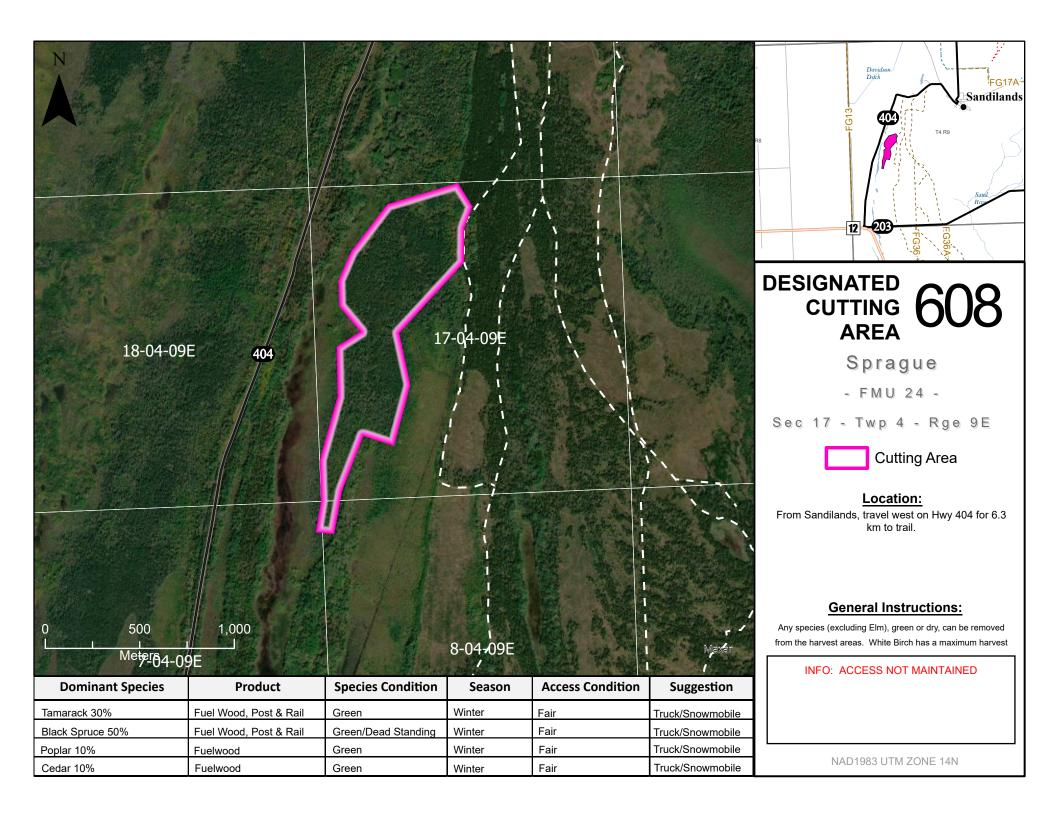
Location:

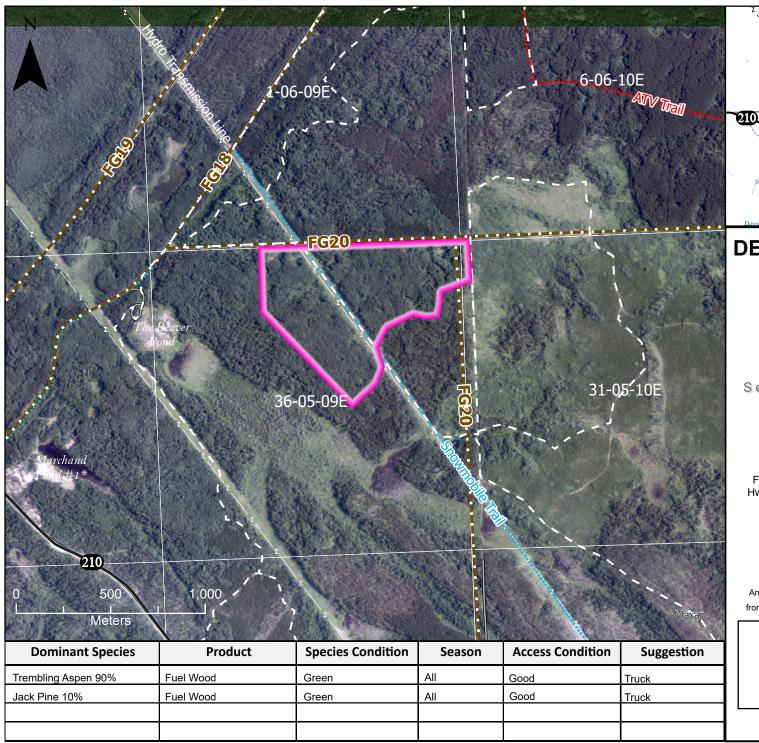
From Piney, travel north on Hwy 89 for 1.2 km to Hwy 201. Travel west on Hwy 201 for 7.2 km.

General Instructions:

Any species (excluding Elm), green or dry, can be removed from the harvest areas. White Birch has a maximum harvest

INFO: PROTECTED Wildlife Management Area south of highway. NO TRESPASSING







Sprague

- FMU 24 -

Sec 35 - Twp 5 - Rge 9E



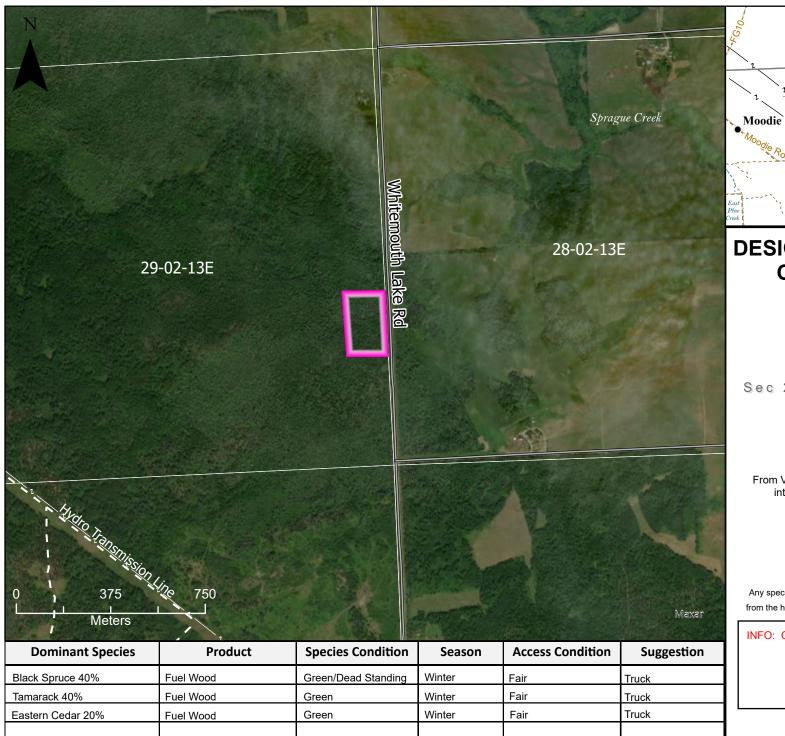
Location:

From jct of Hwy 210 & Hwy 404, travel east on Hwy 210 for 400 m to Fireguard 18. Travel north on Fireguard 18 for 1.6 km to Fireguard 20. Travel east on Fireguard 20 for 500 m.

General Instructions:

Any species (excluding Elm), green or dry, can be removed from the harvest areas. White Birch has a maximum harvest

INFO: Do not leave debris on road/trail.



DESIGNATED CUTTING AREA

Sprague Creek

Sprague

- FMU 24 -

Sec 29 - Twp 2 - Rge 13E



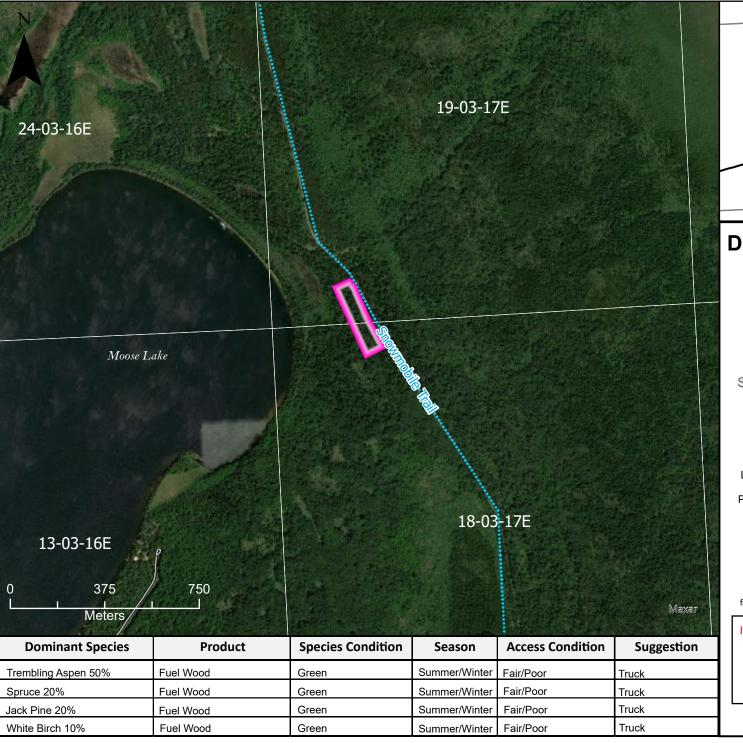
Location:

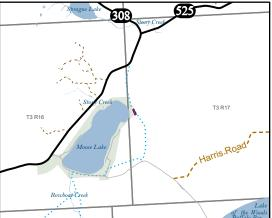
From Vassar, head north on Main Street (turns into Whitemouth Lake Road) for 9 km

General Instructions:

Any species (excluding Elm), green or dry, can be removed from the harvest areas. White Birch has a maximum harvest

INFO: Condition is a mixture of dry standing and green





Sprague

- FMU 24 -

Sec19 - Twp 3 - Rge 17E



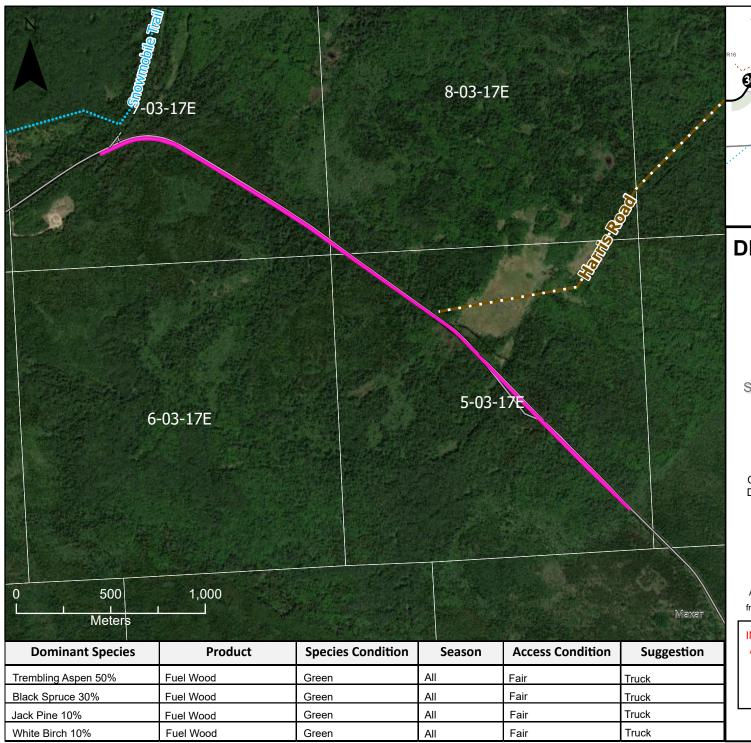
Location:

Located in the Moose Lake Provincial Park along the Scenic Drive. Approx. 2.5km north of Birch Point Rd. Park permit may be required. ACCESS FAIR UNTIL SNOW.

General Instructions:

Any species (excluding Elm), green or dry, can be removed from the harvest areas. White Birch has a maximum harvest

INFO: Max 2 cords of birch. Max 10 cords total. All debris to be cleared off road. No felling onto road. No cutting beyond 10m from ROW.





Sprague

- FMU 24 -

Sec 5 - Twp 3 - Rge 17E



Location:

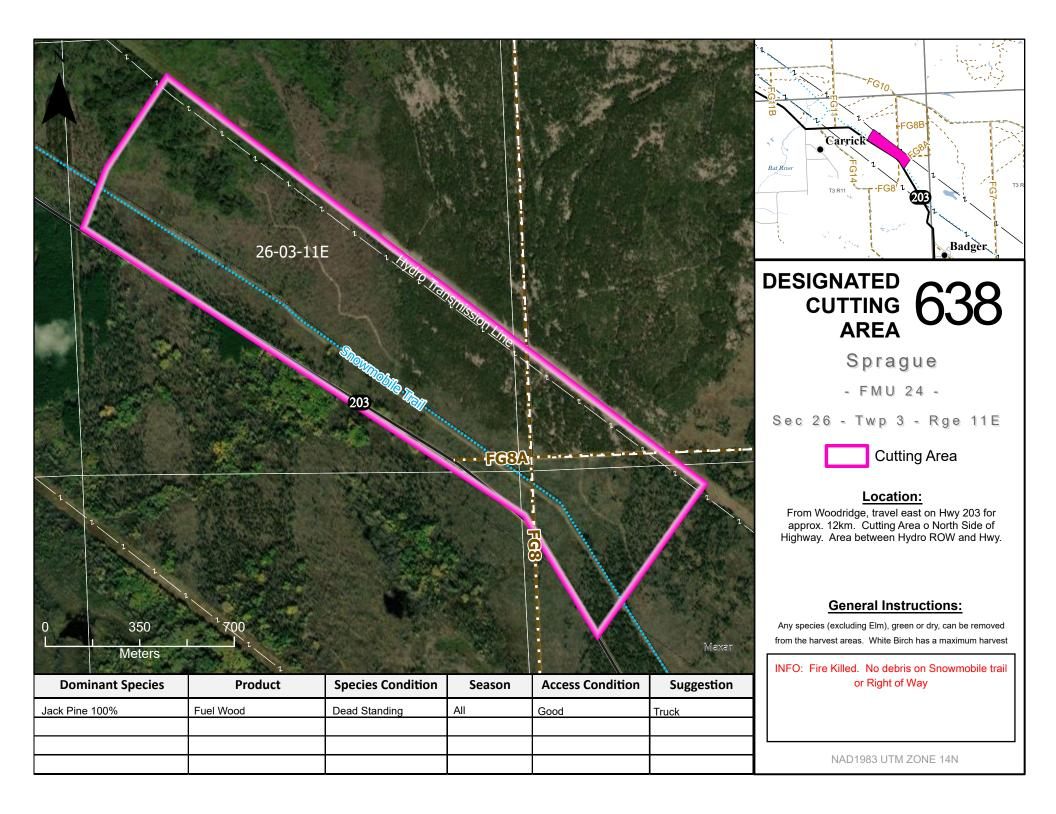
Cutting Area begins at the Junction of the Scenic Drive and Birch Point Road. The area is situated on the south side of the Birch Point Road for approx. 3.5km. Park permit may be required.

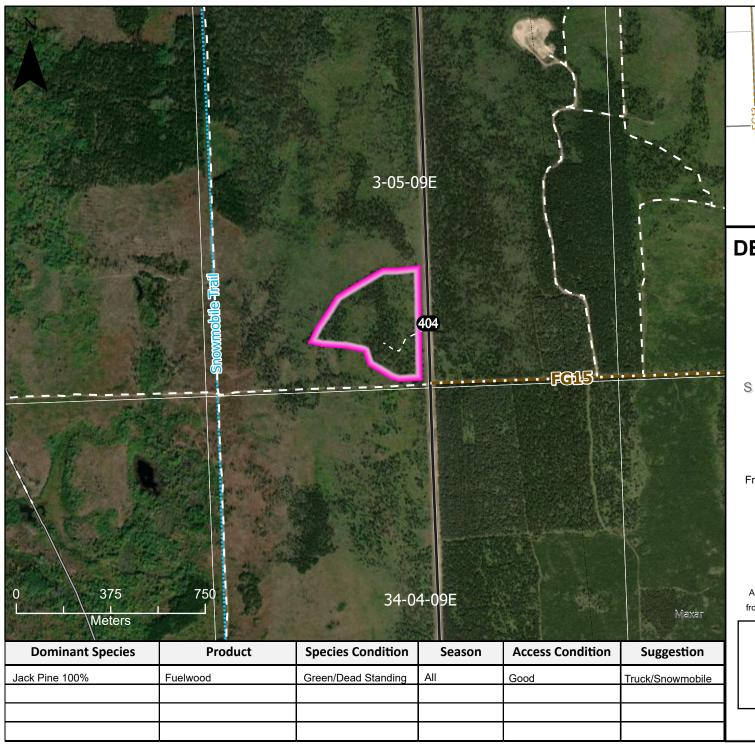
General Instructions:

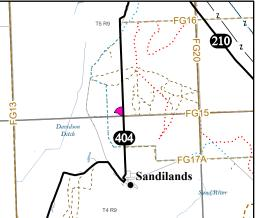
Any species (excluding Elm), green or dry, can be removed from the harvest areas. White Birch has a maximum harvest

INFO: Max 2 cords of birch. Max 10 cords total.

All debris to be cleared off road. No felling onto roadway. No harvesting beyond 5m of gravel edge.







Sprague

- FMU 24 -

Sec 3 - Twp 5 - Rge 9E



Location:

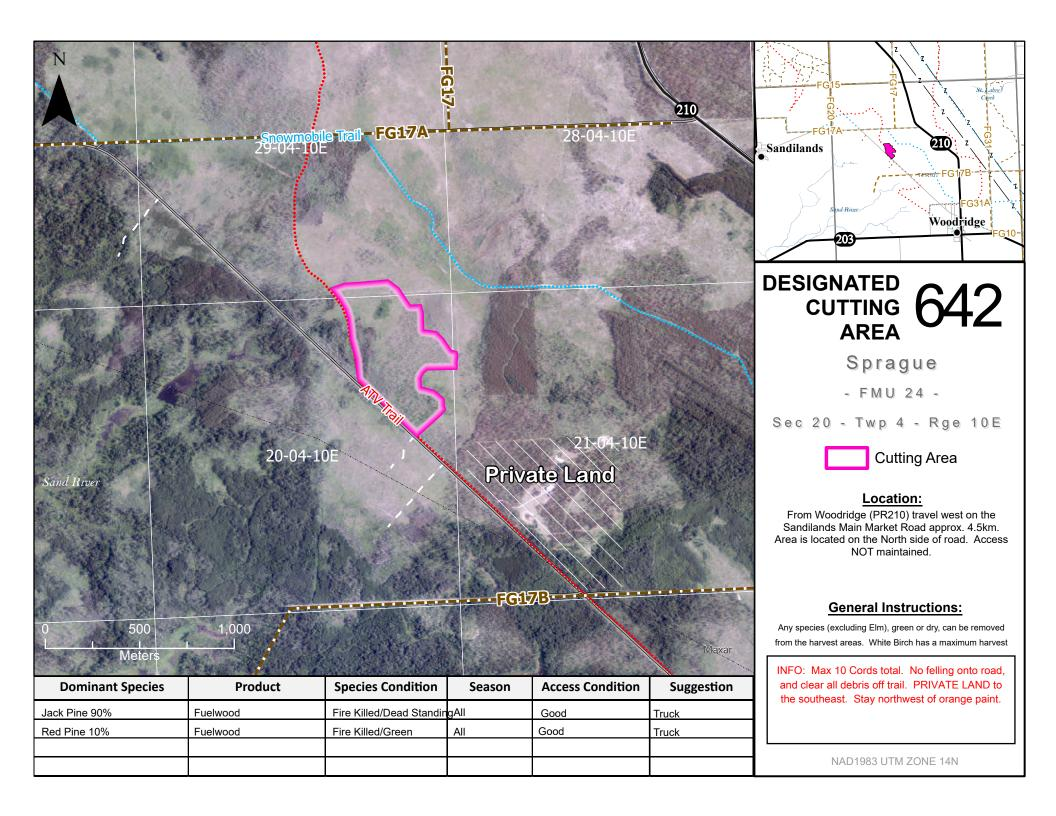
From Sandilands, travel 1.7km north on PTH 404.

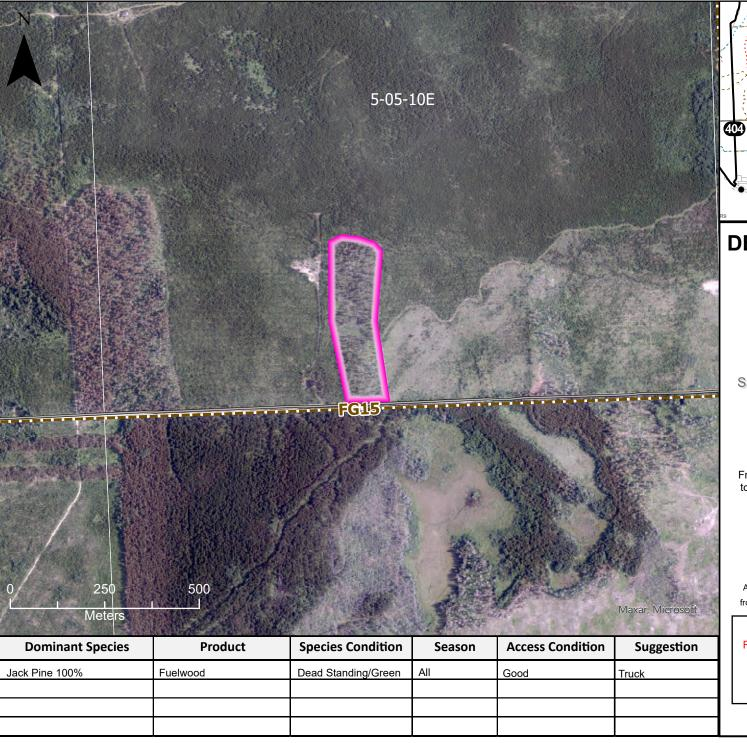
DCA is on west side of highway

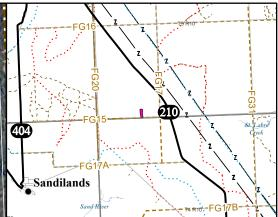
General Instructions:

Any species (excluding Elm), green or dry, can be removed from the harvest areas. White Birch has a maximum harvest

INFO: Do not leave debris on road/trail.







Sprague

- FMU 24 -

Sec 5 - Twp 5 - Rge 10E



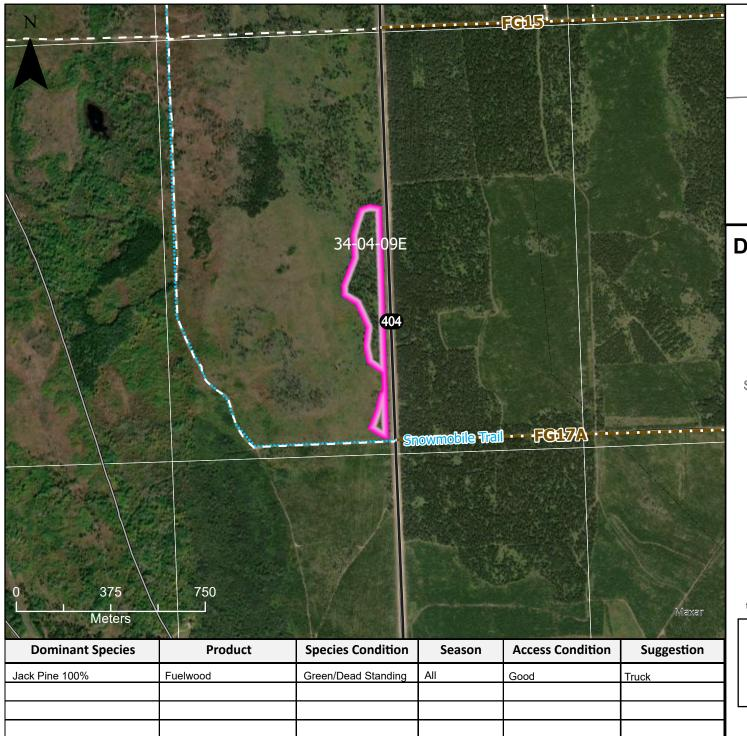
Location:

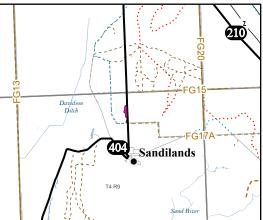
From Woodridge, travel north on Hwy 210 for 9km to Fireguard 15. Travel west on Fireguard 15 for 1.5km.

General Instructions:

Any species (excluding Elm), green or dry, can be removed from the harvest areas. White Birch has a maximum harvest

INFO: Harvesting area is on north side of Fireguard 15 only. DO NOT DAMAGE REGEN.





Sprague

- FMU 24 -

Sec 34 - Twp 04 - Rge 10E



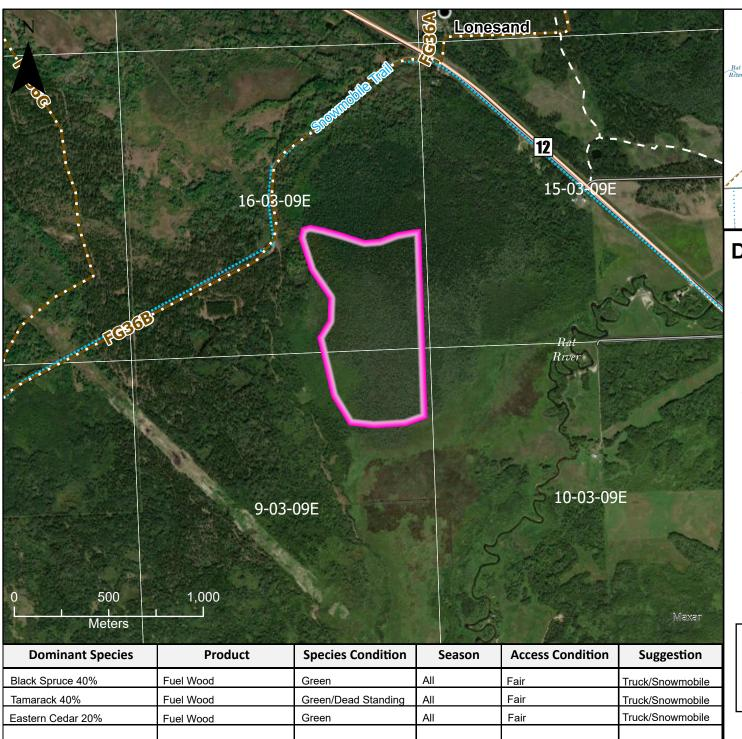
Location:

From PR 210 and 404, travel south on 404 for 10km. DCA located on West side of 404.

General Instructions:

Any species (excluding Elm), green or dry, can be removed from the harvest areas. White Birch has a maximum harvest

INFO: Keep all debris off road/trail.





Lonesand

Steinbach

12

- FMU 24 -

Sec 16 - Twp 3 - Rge 9E



Location:

From jct of Hwy 12 & Hwy 404, travel south on Hwy 12 for 7 km to Fireguard 36A. Travel south on Fireguard 36A for 1.4 km to trail. Travel south on trail for 1.4 km.

General Instructions:

Any species (excluding Elm), green or dry, can be removed from the harvest areas. White Birch has a maximum harvest

INFO: Winter Access not maintained.