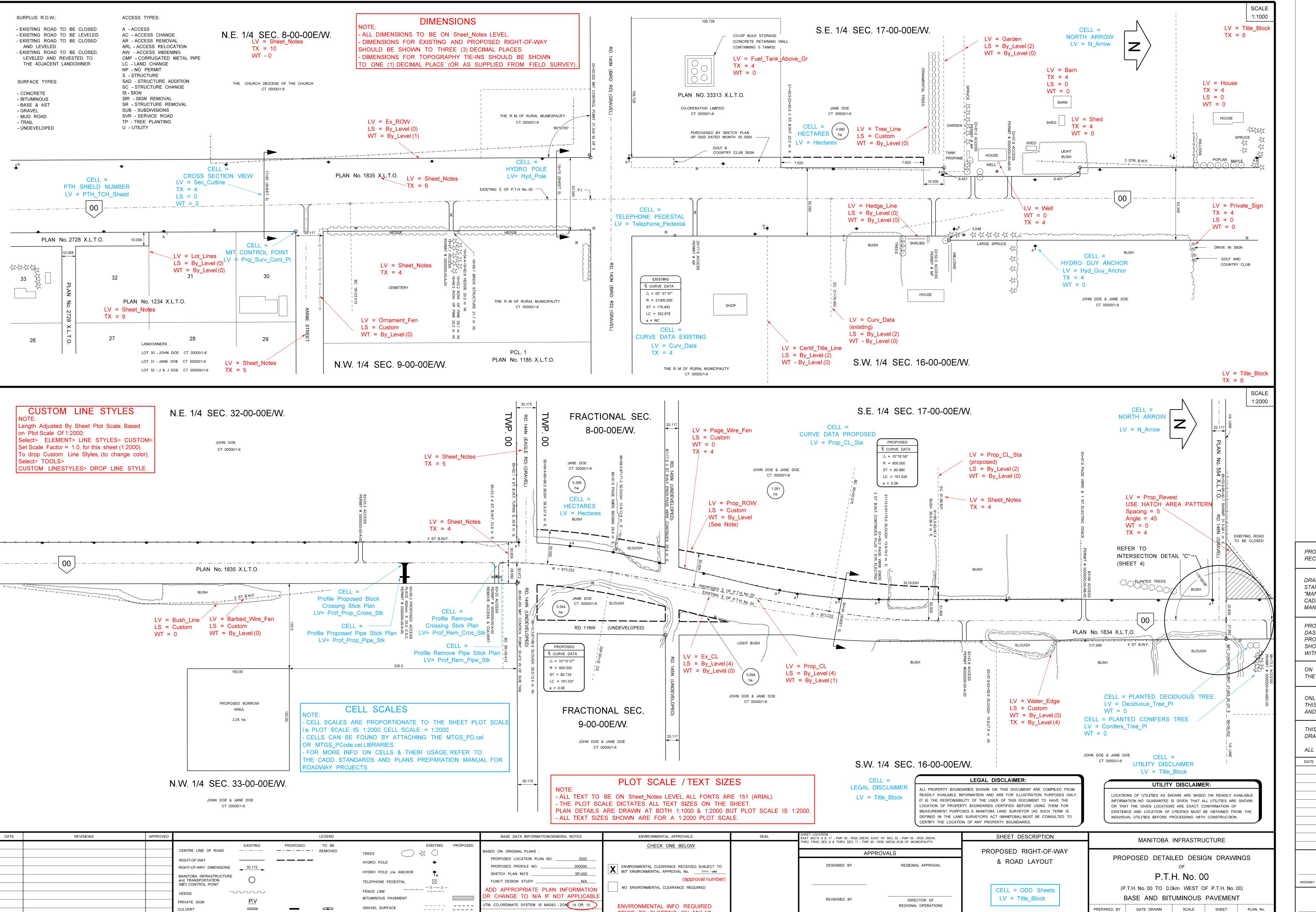


KEY PLAN RECOMMENDED SCALE IS 1:10 000 DRAFTING STANDARDS MUST CONFORM WITH THE STANDARDS OUTLINED IN "MANITOBA INFRASTRUCTURE AND TRANSPORTATION'S CADD STANDARDS AND PLANS PREPARATION MANUAL FOR ROADWAY PROJECTS." DATED FEBRUARY 2016 THIS DRAWING ILLUSTRATES DRAWING LAYOUT AND DRAFTING STANDARDS ONLY. ALL DRAWINGS ARE TO BE SUBMITTED ON MYLAR. RECOMMENDED Manitoba 🐆 DIRECTOR OF HIGHWAY PLANNING AND DESIGN BRANCH APPROVED TITLE: DETAILED DESIGN DRAWINGS SHOWING DRAFTING STANDARDS EXECUTIVE DIRECTOR OF DRAFTING DATE: HIGHWAY ENGINEERING SECTION AUG. 12/16

PLAN No. ISSUED BY HPD



PRIOR TO PLOTTING ON MYLAR

MIT STANDARD ENGINEERING DRAWINGS FOR DDDs_2016.DGN

DATE: _____

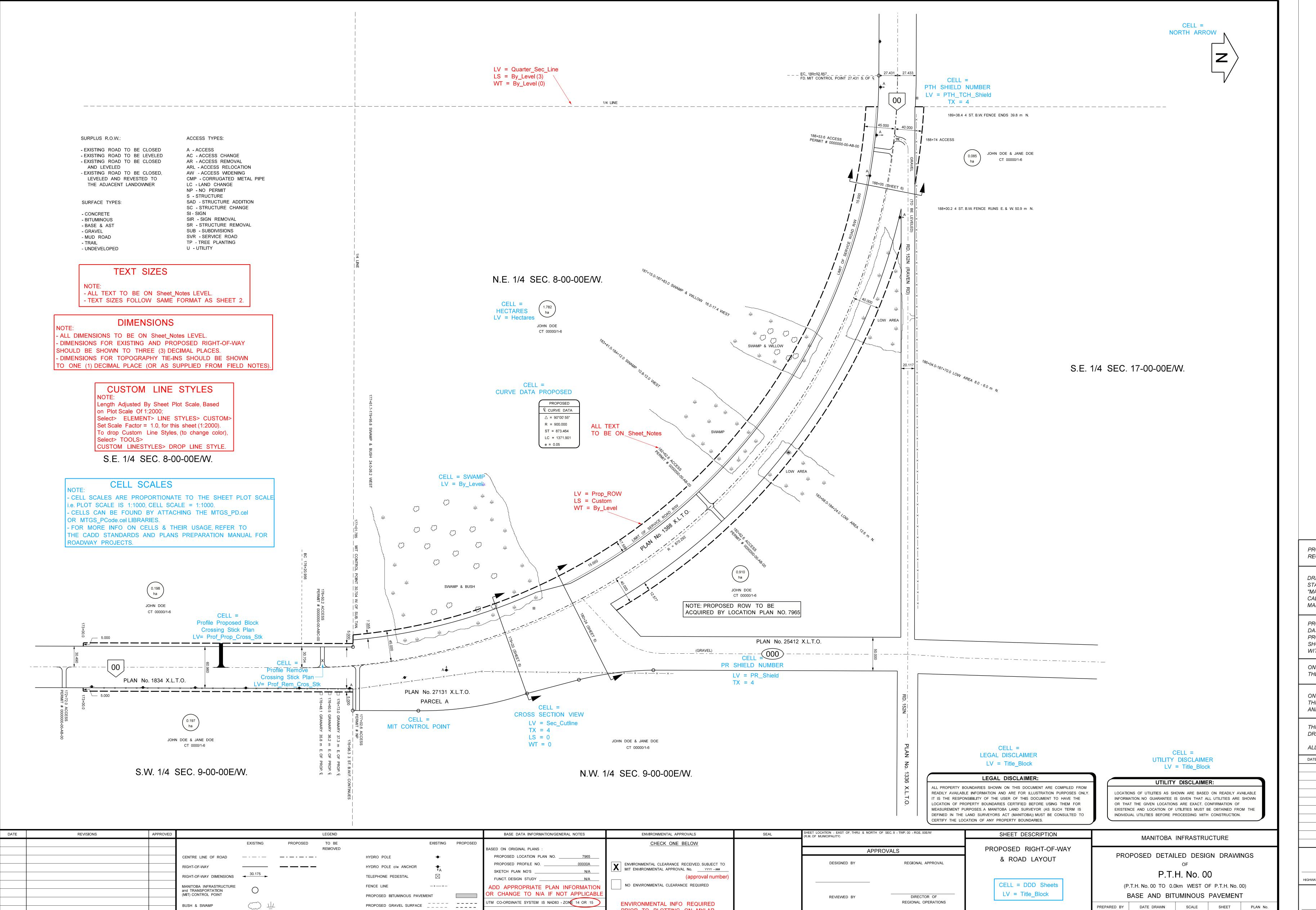
ROAD TO BE CLOSED

ACCESSES

PROPOSED RIGHT-OF-WAY PLAN, RECOMMENDED SCALES AS PER LOCATION PLAN STANDARDS. DRAFTING STANDARDS MUST CONFORM WITH THE STANDARDS OUTLINED IN "MANITOBA INFRASTRUCTURE AND TRANSPORTATION'S CADD STANDARDS AND PLANS PREPARATION MANUAL FOR ROADWAY PROJECTS." DATED FEBRUARY 2016 PROPERTIES DESCRIBED BY C.T. SHOULD BE SHOWN DASHED (LC=2) PROPERTIES DESCRIBED BY REGISTERED PLAN SHOULD BE SHOWN SOLID (LC=0) WITH LOT No. BLOCK No. PLAN No. & L.T.O. No. SHOWN ON ALL H.M.Q. AND CROWN PROPERTIES SHOWN, THE GOVERNING AUTHORITY SHOULD BE INDICATED ONLY THE APPROVED ALTERNATIVE ROUTE IS SHOWN. THIS INCLUDES PROPOSED RIGHT-OF-WAY, RELATED TEXT AND DIMENSIONING. THIS DRAWING ILLUSTRATES DRAWING LAYOUT AND DRAFTING STANDARDS ONLY. ALL DRAWINGS ARE TO BE SUBMITTED ON MYLAR. RECOMMENDED Manitoba 🐆 DIRECTOR OF HIGHWAY PLANNING AND DESIGN BRANCH APPROVED TITLE: DETAILED DESIGN DRAWINGS SHOWING DRAFTING STANDARDS EXECUTIVE DIRECTOR OF DRAFTING DATE: HIGHWAY ENGINEERING SECTION AUG. 12/16

PLAN No ISSUED BY HPD

REGION No. 00 | 12 AUGUST 2016 | AS SHOWN | 2 OF 9



PRIOR TO PLOTTING ON MYLAR

MIT STANDARD ENGINEERING DRAWINGS FOR DDDs_2016.DGN

ACCESSES

PLAN No. ISSUED BY HPD

SCALE SHEET PLAN No.

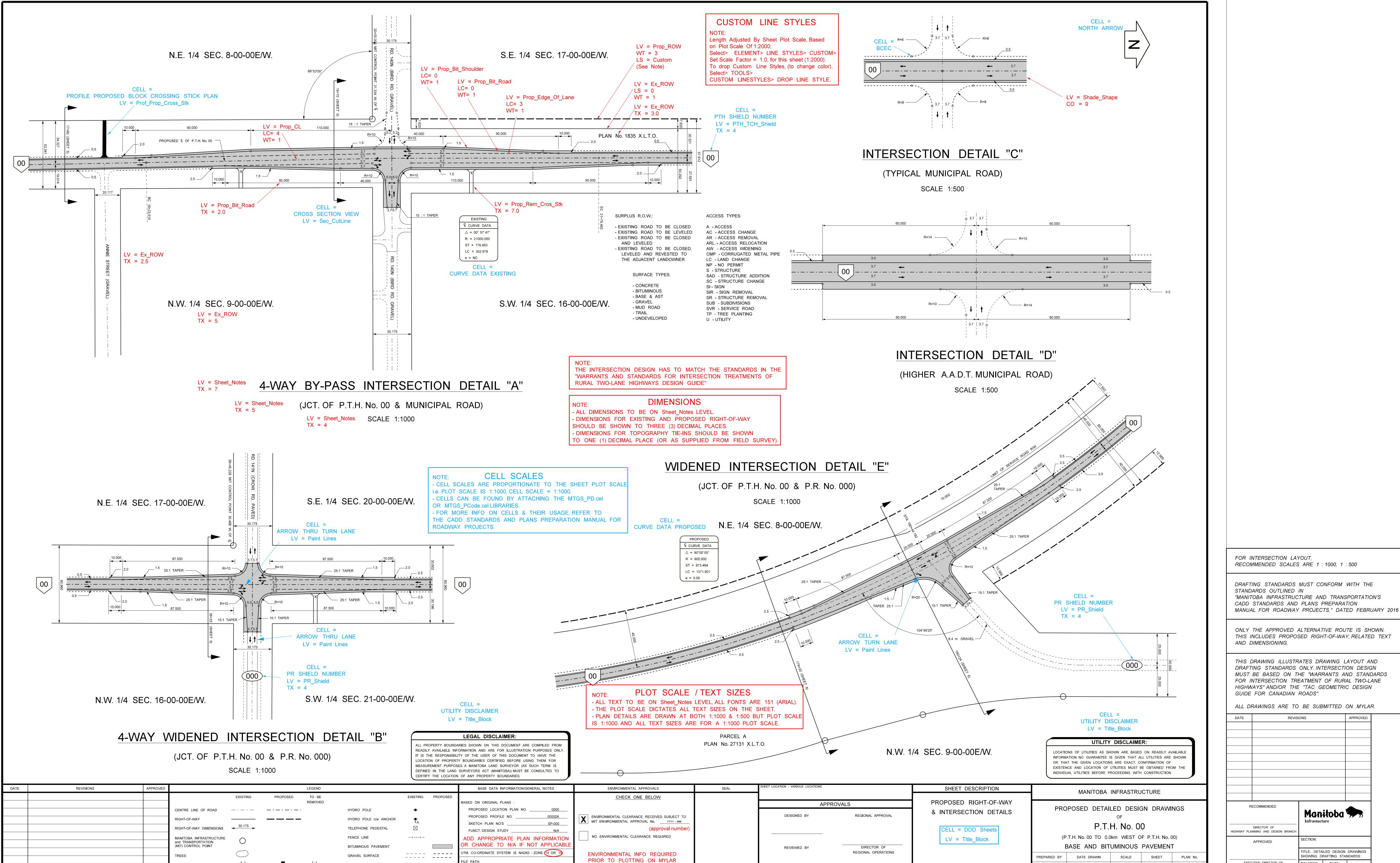
PREPARED BY DATE DRAWN

DATE: _____

PROPOSED RIGHT-OF-WAY PLAN, RECOMMENDED SCALES AS PER LOCATION PLAN STANDARDS. DRAFTING STANDARDS MUST CONFORM WITH THE STANDARDS OUTLINED IN "MANITOBA INFRASTRUCTURE AND TRANSPORTATION'S CADD STANDARDS AND PLANS PREPARATION MANUAL FOR ROADWAY PROJECTS." DATED FEBRUARY 2016 PROPERTIES DESCRIBED BY C.T. SHOULD BE SHOWN DASHED (LC=2) PROPERTIES DESCRIBED BY REGISTERED PLAN SHOULD BE SHOWN SOLID (LC=0) WITH LOT No. BLOCK No. PLAN No. & L.T.O. No. SHOWN ON ALL H.M.Q. AND CROWN PROPERTIES SHOWN, THE GOVERNING AUTHORITY SHOULD BE INDICATED ONLY THE APPROVED ALTERNATIVE ROUTE IS SHOWN. THIS INCLUDES PROPOSED RIGHT-OF-WAY, RELATED TEXT AND DIMENSIONING. THIS DRAWING ILLUSTRATES DRAWING LAYOUT AND DRAFTING STANDARDS ONLY. ALL DRAWINGS ARE TO BE SUBMITTED ON MYLAR. RECOMMENDED Manitoba 🐆 DIRECTOR OF HIGHWAY PLANNING AND DESIGN BRANCH APPROVED TITLE: DETAILED DESIGN DRAWINGS SHOWING DRAFTING STANDARDS EXECUTIVE DIRECTOR OF DRAFTING DATE:

SECTION AUG. 12/16

HIGHWAY ENGINEERING



MIT STANDARD ENGINEERING DRAWINGS FOR DDDs_2016.DG

ACCESSES

REGION No. 00 | 12 AUGUST 2016 | AS SHOWN | 4 OF 9

RECOMMENDED

Manitoba 📆 DIRECTOR OF HIGHWAY PLANNING AND DESIGN BRANCH APPROVED TITLE: DETAILED DESIGN DRAWINGS SHOWING DRAFTING STANDARDS

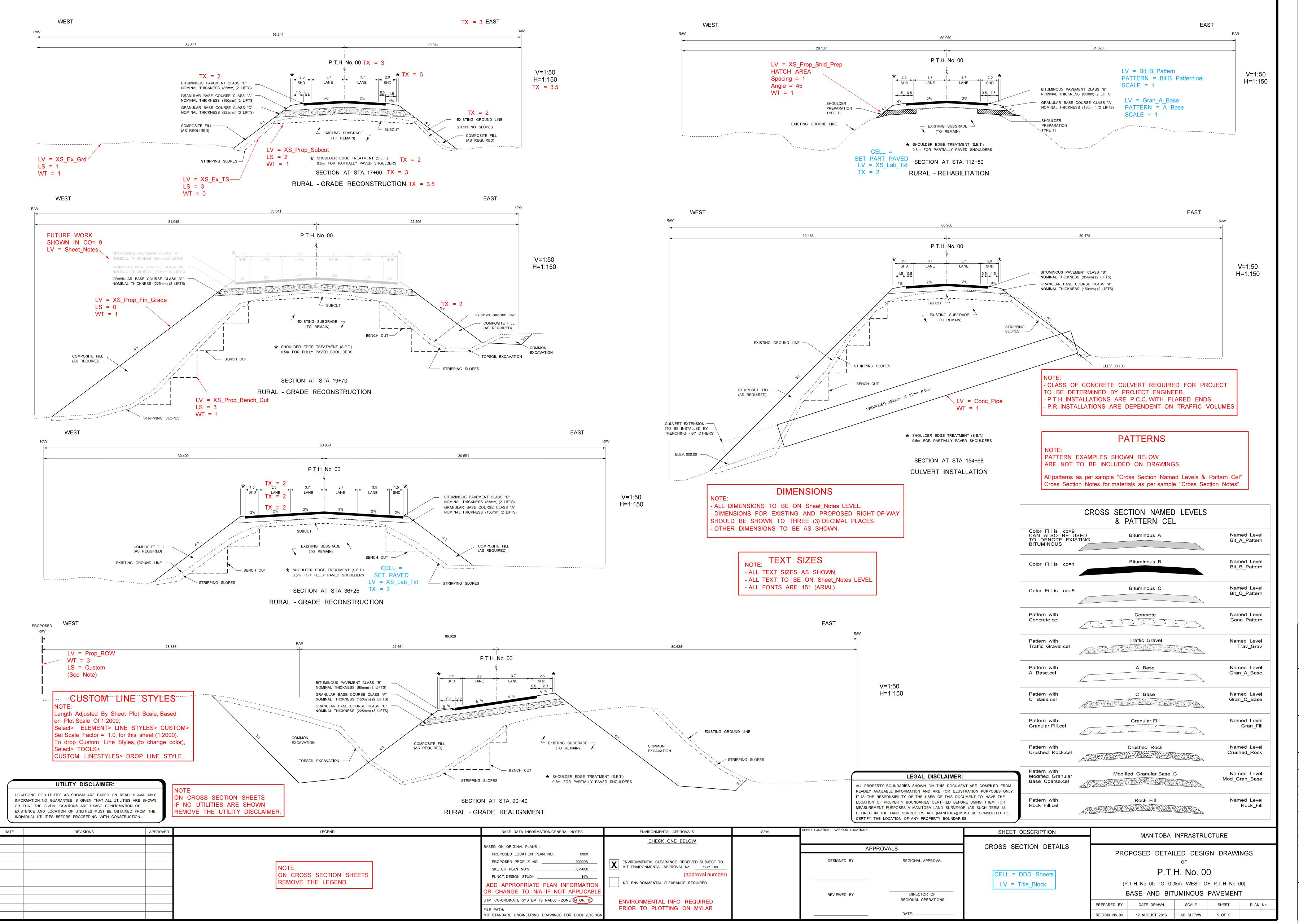
HIGHWAY ENGINEERING

DRAFTING DATE:

SECTION AUG. 12/16

PLAN No. ISSUED BY HPD

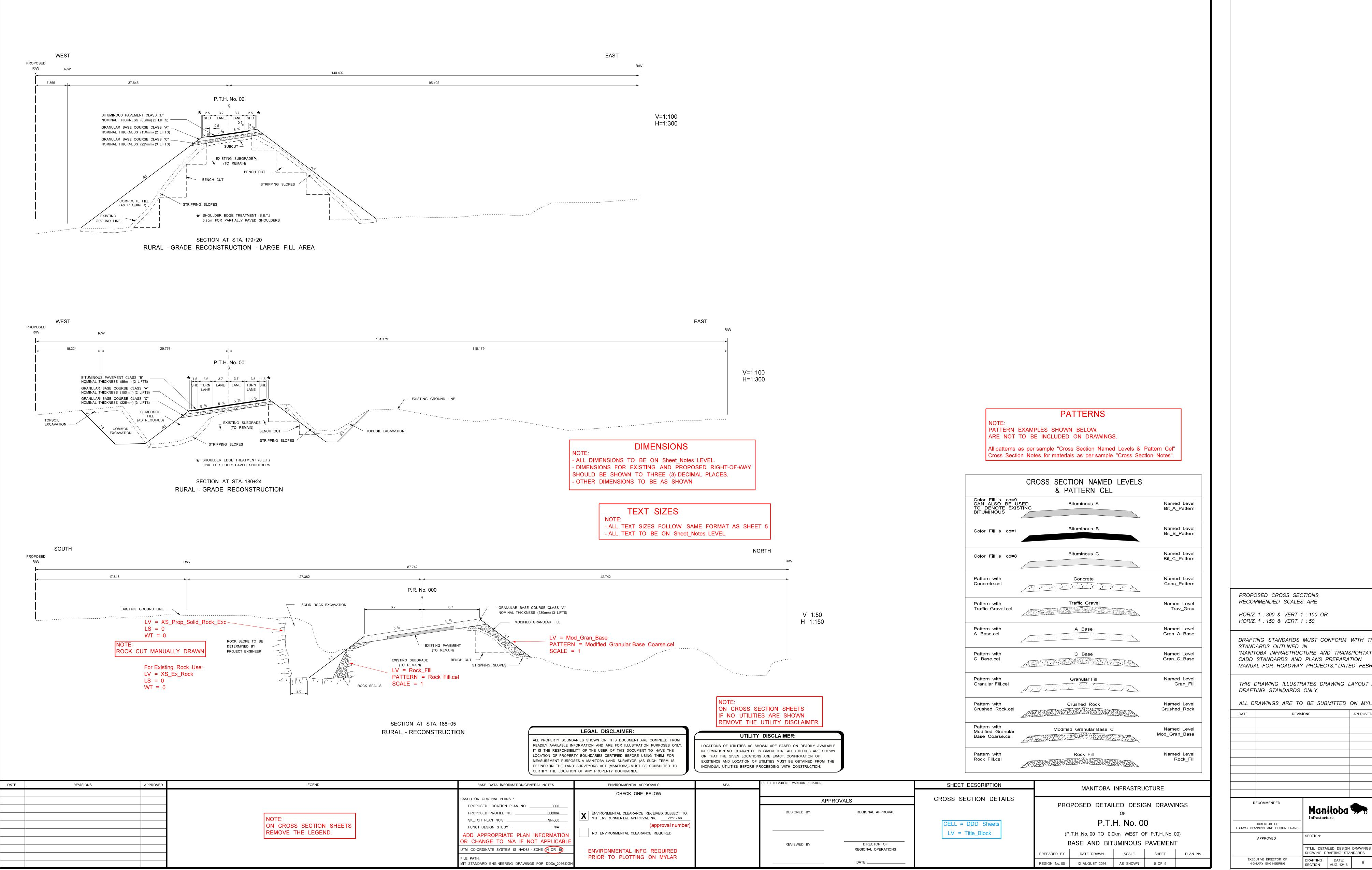
DATE: _____



HORIZ. 1 : 300 & VERT. 1 : 100 OR HORIZ. 1 : 150 & VERT. 1 : 50 DRAFTING STANDARDS MUST CONFORM WITH THE STANDARDS OUTLINED IN "MANITOBA INFRASTRUCTURE AND TRANSPORTATION'S CADD STANDARDS AND PLANS PREPARATION MANUAL FOR ROADWAY PROJECTS." DATED FEBRUARY 2016 THIS DRAWING ILLUSTRATES DRAWING LAYOUT AND DRAFTING STANDARDS ONLY. ALL DRAWINGS ARE TO BE SUBMITTED ON MYLAR. RECOMMENDED Manitoba 🐆 DIRECTOR OF HIGHWAY PLANNING AND DESIGN BRANCH APPROVED TITLE: DETAILED DESIGN DRAWINGS SHOWING DRAFTING STANDARDS EXECUTIVE DIRECTOR OF DRAFTING DATE: HIGHWAY ENGINEERING SECTION AUG. 12/16

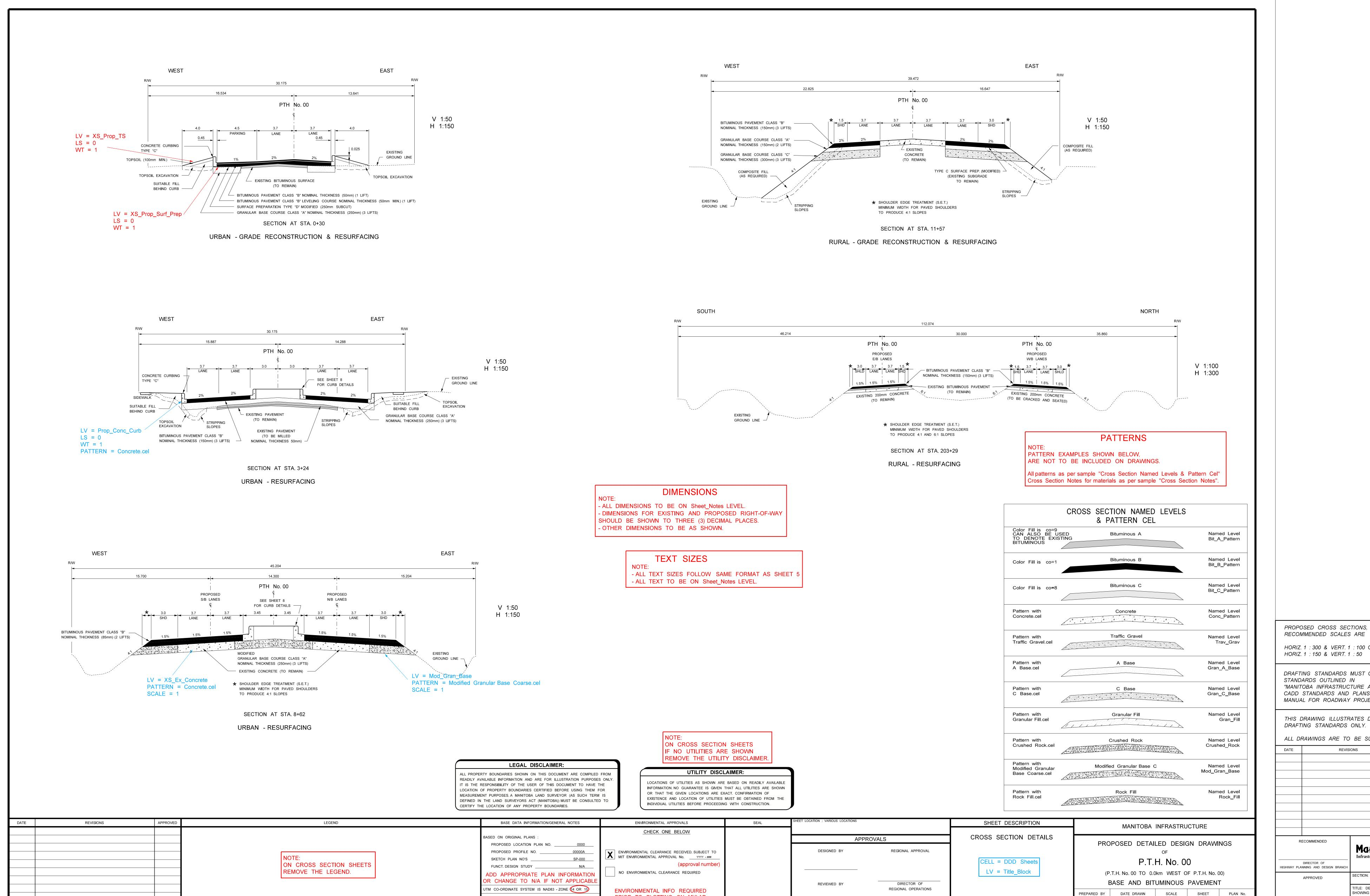
PROPOSED CROSS SECTIONS, RECOMMENDED SCALES ARE

PLAN No. ISSUED BY HPD



PLAN No. ISSUED BY HPD

HORIZ. 1 : 300 & VERT. 1 : 100 OR DRAFTING STANDARDS MUST CONFORM WITH THE "MANITOBA INFRASTRUCTURE AND TRANSPORTATION'S CADD STANDARDS AND PLANS PREPARATION MANUAL FOR ROADWAY PROJECTS." DATED FEBRUARY 2016 THIS DRAWING ILLUSTRATES DRAWING LAYOUT AND DRAFTING STANDARDS ONLY. ALL DRAWINGS ARE TO BE SUBMITTED ON MYLAR.



PRIOR TO PLOTTING ON MYLAR

MIT STANDARD ENGINEERING DRAWINGS FOR DDDs_2016.DGN

DATE: _____

PLAN No. ISSUED BY HPD

REGION No. 00 | 12 AUGUST 2016 | AS SHOWN | 7 OF 9

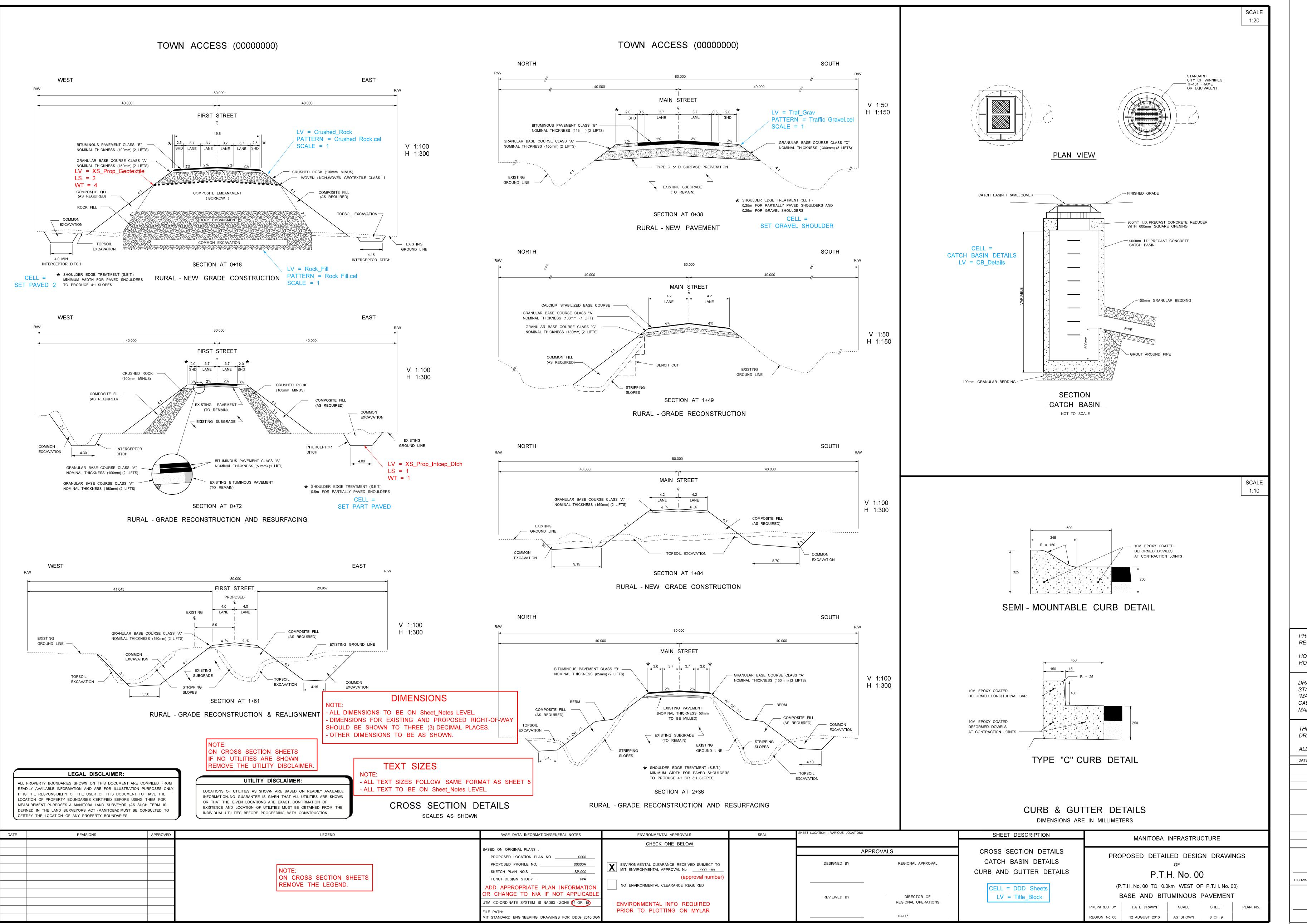
HORIZ. 1 : 300 & VERT. 1 : 100 OR HORIZ. 1 : 150 & VERT. 1 : 50 DRAFTING STANDARDS MUST CONFORM WITH THE STANDARDS OUTLINED IN "MANITOBA INFRASTRUCTURE AND TRANSPORTATION'S CADD STANDARDS AND PLANS PREPARATION MANUAL FOR ROADWAY PROJECTS." DATED FEBRUARY 2016 THIS DRAWING ILLUSTRATES DRAWING LAYOUT AND DRAFTING STANDARDS ONLY. ALL DRAWINGS ARE TO BE SUBMITTED ON MYLAR. RECOMMENDED Manitoba 🐆 DIRECTOR OF HIGHWAY PLANNING AND DESIGN BRANCH APPROVED TITLE: DETAILED DESIGN DRAWINGS SHOWING DRAFTING STANDARDS

DRAFTING DATE:

SECTION AUG. 12/16

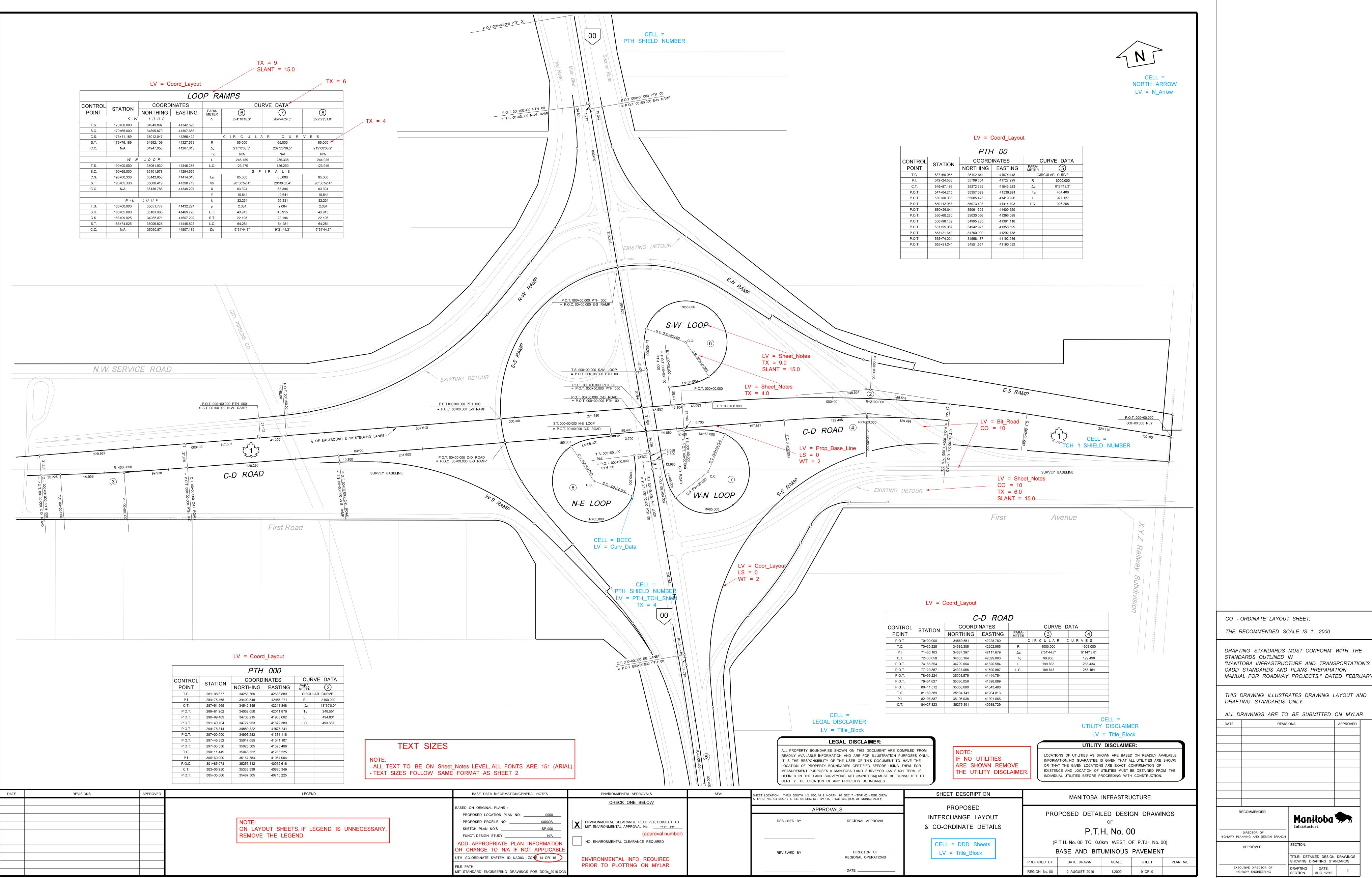
EXECUTIVE DIRECTOR OF

HIGHWAY ENGINEERING



PLAN No. ISSUED BY HPD

PROPOSED CROSS SECTIONS, RECOMMENDED SCALES ARE HORIZ. 1 : 300 & VERT. 1 : 100 OR HORIZ. 1 : 150 & VERT. 1 : 50 DRAFTING STANDARDS MUST CONFORM WITH THE STANDARDS OUTLINED IN "MANITOBA INFRASTRUCTURE AND TRANSPORTATION'S CADD STANDARDS AND PLANS PREPARATION MANUAL FOR ROADWAY PROJECTS." DATED FEBRUARY 2016 THIS DRAWING ILLUSTRATES DRAWING LAYOUT AND DRAFTING STANDARDS ONLY. ALL DRAWINGS ARE TO BE SUBMITTED ON MYLAR. RECOMMENDED Manitoba 🐆 DIRECTOR OF HIGHWAY PLANNING AND DESIGN BRANCH APPROVED TITLE: DETAILED DESIGN DRAWINGS SHOWING DRAFTING STANDARDS EXECUTIVE DIRECTOR OF DRAFTING DATE: HIGHWAY ENGINEERING SECTION AUG. 12/16



MANUAL FOR ROADWAY PROJECTS." DATED FEBRUARY 2016 THIS DRAWING ILLUSTRATES DRAWING LAYOUT AND DRAFTING STANDARDS ONLY. ALL DRAWINGS ARE TO BE SUBMITTED ON MYLAR. RECOMMENDED Manitoba 🐆 DIRECTOR OF HIGHWAY PLANNING AND DESIGN BRANCH APPROVED TITLE: DETAILED DESIGN DRAWINGS SHOWING DRAFTING STANDARDS DRAFTING DATE: SECTION AUG. 12/16 HIGHWAY ENGINEERING

PLAN No. ISSUED BY HPD