

2010 Community Mapping Program



2 year program under the Far North Geomapping Initiative



Linda Murphy Precambrian Geologist Ph 204-945-6288

> Anders Carlson Mineral Geologist

Funded by

Manitoba Geological Survey, Innovation, Energy and Mines and Labour Market Skills Division, Manitoba Competitiveness, Training and Trade



Partnered with

Canada Manitoba

The Sayisi Dene First Nation at Tadoule Lake, Manitoba

What is a community mapping program?

Members of a remote or First Nation community are encouraged to accompany MGS staff geologists in their traditional land and learn how we map bedrock









Goals

- Increase awareness of the geology of their area
- Provide basic mineral exploration
 experience
- Foster information sharing between First Nations and Manitoba Geological Survey
- Provide a geological contact person for First Nation communities





Communication



Information meetings at Tadoule Lake prior and during the program





Friendship

Maria Maria

1.411



Navigation data collection mapping in a remote camp

07-0

Perspectives

The Sayisi Dene were dislocated from their traditional lands and lifestyle in 1956

OSt Mark Miles Churchill North Knife





Infrastructure





eco-tourism

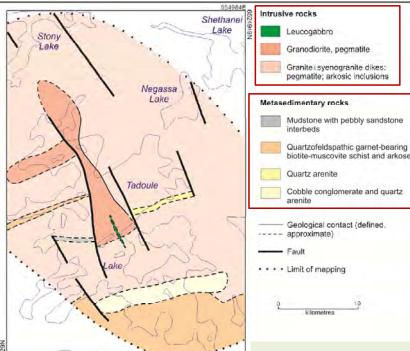














Slivers of metamorphosed sedimentary rock



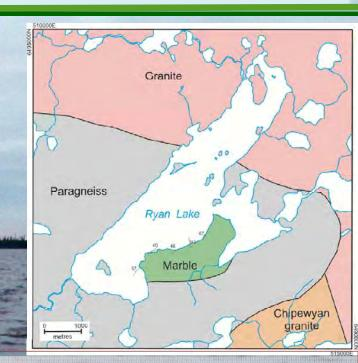






2010 Ryan Lake marble occurrence

Impure dolomitic marble made up of several bedding components: layered and podiform with intervening pebbly carbonate sandstone



Beds contain: chert clasts, nodules and stringers as well as carbonate-quartz matrix and thin red laminae










Stromatolitic marble

A Paleoproterozoic metamorphosed stromatolite bioherm that formed in a shallow marine-platform environment. Stromatolites are organosedimentary structures that form during the growth of photosynthesizing cyanobacteria, which induce carbonate. These algal mats capture nutrients and collect sediment from the water column.





What do we accomplish with this program?

We teach our geological perspectiveWe learn the Sayisi Dene land-use perspective- Cultural-traditional aerial land viewWe exchange ideas for economic developmentEco-tourismEnvironmentMineral explorationArtistic talent

By working together to understand perspectives, we encourage a balanced approach that enhances

Manitoba's geological knowledge base
Sayisi Dene land use planning
Economic development

In the language of the Sayisi Dene of Tadoule Lake Masi Cho

Chief and Council of the Sayisi Dene First Nation Sayisi Dene Nene Land Claims Secretariat Sayisi Dene Education Authority Elders Council Youth Council

Dene-Tzi Marble

2009 and 2010 **M. Powderhorn**

Participants

J. Thorassie J.J. Jawbone G. Yassie









S. Cutlip





D. Summerville







Dene-Tzi Marble





